TOWN OF WINCHENDON

Conservation Commission



WINCHENDON TOWN CLERK RCUD JUN 29 2022 PM4:40 Telephone (978) 297-5410

109 Front Street Winchendon, Massachusetts 01475-1758

Legal Notice Winchendon Conservation Commission

Pursuant to the provisions of M.G.L. Chapter 131, Section 40, and the Town of Winchendon Wetlands Protection Bylaw, the Winchendon Conservation Commission will hold a public hearing on Thursday, July 14, 2022 at 7:05 pm to consider the Notice of Intent filed by applicant Chris Kapsimalis, owner Julie Horman (Deceased) of 770 River Street, Assessors Map 4 Parcel 136. Construction of a septic system to serve an existing dwelling within the 100' buffer zone of a wetland. The hearing will be held in the Second Floor Auditorium at Town Hall - 109 Front St., Winchendon, MA 01475. Alternative translation and accommodation for disabled persons is available by advance request.

For additional information email <u>mmarro@townofwinchendon.com</u>.

July 6, 2022



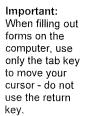
Massachusetts Department of Environmental Protection Bureau of Resource Protection - Wetlands

Provided by MassDEP:

WPA Form 3 – Notice of Intent

Massachusetts Wetlands Protection Act M.G.L. c. 131, §40

MassDEP File Number Document Transaction Number Winchendon City/Town





Note: Before completing this form consult your local Conservation Commission regarding any municipal bylaw or ordinance.

A. General Information	Α.	General	Information
------------------------	----	---------	-------------

Project Location (Note: electronic filers will click on button to locate project site): 1.

770 River Street		Winchendor	า	01475
a. Street Address	· · · · · · · · · · · · · · · · · · ·	b. City/Town		c. Zip Code
lotitude and longitude.		42.68438		-72.10366
Latitude and Longitude	e.	d. Latitude		e. Longitude
4		136		
f. Assessors Map/Plat Num	ber	g. Parcel /Lot N	lumber	
. Applicant:				
Chris		Kapsimal	is	
a. First Name		b. Last Nam	ne	
c. Organization				
25 Pinewood Road				
d. Street Address				
Bolton		MA		01740
e. City/Town		f. State		g. Zip Code
		chris.kapsimalis	87@gmail.co	m
h. Phone Number	i. Fax Number	j. Email Address		· · · · · · · · · · · · · · · · · · ·
	ed if different from app	licant): Che	ck if more th	an one owner
Property owner (requir		·····)· 🛄 ····		
Property owner (requir Julie		,		
		,	Deceased)	
Julie		Horman (Deceased)	
Julie		Horman (Deceased)	
Julie a. First Name		Horman (Deceased)	
Julie a. First Name c. Organization		Horman (Deceased)	
Julie a. First Name c. Organization 770 River Street		Horman (Deceased)	01475
Julie a. First Name c. Organization 770 River Street d. Street Address		b. Last Nam	Deceased)	
Julie a. First Name c. Organization 770 River Street d. Street Address Winchendon	i. Fax Number	Horman (b. Last Nam MA f. State	Deceased)	01475
Julie a. First Name c. Organization 770 River Street d. Street Address Winchendon e. City/Town h. Phone Number	i. Fax Number	Horman (b. Last Nam	Deceased)	01475
Julie a. First Name c. Organization 770 River Street d. Street Address Winchendon e. City/Town h. Phone Number Representative (if any)	i. Fax Number	MA f. State j. Email address	Deceased)	01475
Julie a. First Name c. Organization 770 River Street d. Street Address Winchendon e. City/Town h. Phone Number Representative (if any) Trevor	i. Fax Number	MA f. State j. Email address Fletcher	Deceased)	01475
Julie a. First Name c. Organization 770 River Street d. Street Address Winchendon e. City/Town h. Phone Number Representative (if any) Trevor a. First Name	i. Fax Number	MA f. State j. Email address	Deceased)	01475
Julie a. First Name c. Organization 770 River Street d. Street Address Winchendon e. City/Town h. Phone Number Representative (if any) Trevor a. First Name GRAZ Engineering, LL	i. Fax Number	MA f. State j. Email address Fletcher	Deceased)	01475
Julie a. First Name c. Organization 770 River Street d. Street Address Winchendon e. City/Town h. Phone Number Representative (if any) Trevor a. First Name GRAZ Engineering, LL c. Company	i. Fax Number	MA f. State j. Email address Fletcher	Deceased)	01475
Julie a. First Name c. Organization 770 River Street d. Street Address Winchendon e. City/Town h. Phone Number Representative (if any) Trevor a. First Name GRAZ Engineering, LL c. Company 323 W Lake Road	i. Fax Number	MA f. State j. Email address Fletcher	Deceased)	01475
Julie a. First Name c. Organization 770 River Street d. Street Address Winchendon e. City/Town h. Phone Number Representative (if any) <u>Trevor</u> a. First Name <u>GRAZ Engineering, LL</u> c. Company 323 W Lake Road d. Street Address	i. Fax Number	MA f. State j. Email address Fletcher b. Last Nam	Deceased)	01475 g. Zip Code
Julie a. First Name c. Organization 770 River Street d. Street Address Winchendon e. City/Town h. Phone Number Representative (if any) <u>Trevor</u> a. First Name <u>GRAZ Engineering, LL</u> c. Company <u>323 W Lake Road</u> d. Street Address Fitzwilliam	i. Fax Number	MA f. State j. Email address Fletcher b. Last Nam	Deceased)	01475 g. Zip Code
Julie a. First Name c. Organization 770 River Street d. Street Address Winchendon e. City/Town h. Phone Number Representative (if any) Trevor a. First Name GRAZ Engineering, LL c. Company 323 W Lake Road d. Street Address Fitzwilliam e. City/Town	i. Fax Number	MA f. State j. Email address Fletcher b. Last Nam NH f. State	Deceased) ne	01475 g. Zip Code
Julie a. First Name c. Organization 770 River Street d. Street Address Winchendon e. City/Town h. Phone Number Representative (if any) <u>Trevor</u> a. First Name <u>GRAZ Engineering, LL</u> c. Company <u>323 W Lake Road</u> d. Street Address Fitzwilliam	i. Fax Number	MA f. State j. Email address Fletcher b. Last Nam	Deceased) ne	01475 g. Zip Code

5. Total WPA Fee Paid (from NOI Wetland Fee Transmittal Form):

\$110.00	\$42.50	\$142.50 (\$75 Local Bylaw)
a. Total Fee Paid	b. State Fee Paid	c. City/Town Fee Paid



Massachusetts Department of Environmental Protection Provided by MassDEP: Bureau of Resource Protection - Wetlands

WPA Form 3 – Notice of Intent

Massachusetts Wetlands Protection Act M.G.L. c. 131, §40

MassDEP	File Number
	11 () ()
Document	Transaction Number
Winchen	
City/Town	

A. General Information (continued)

6. General Project Description:

We are proposing the construction of a septic system partially within the 50' buffer zone of a wetland to service an existing house.

7a. Project Type Checklist:	(Limited Project Types see Section A. 7b.)
-----------------------------	--

1.	Single Family Home	2. 🔲 Residential Subdivision
3.	Commercial/Industrial	4. Dock/Pier
5.	Utilities	6. 🔲 Coastal engineering Structure
7.	Agriculture (e.g., cranberries, forestry)	8. 🔲 Transportation
9.	Other	

7b. Is any portion of the proposed activity eligible to be treated as a limited project (including Ecological Restoration Limited Project) subject to 310 CMR 10.24 (coastal) or 310 CMR 10.53 (inland)?

1. Yes	No.	If yes, describe which limited project applies to this project. (See 310 CMR
		10.24 and 10.53 for a complete list and description of limited project types)

2. Limited Project Type

If the proposed activity is eligible to be treated as an Ecological Restoration Limited Project (310 CMR10.24(8), 310 CMR 10.53(4)), complete and attach Appendix A: Ecological Restoration Limited Project Checklist and Signed Certification.

8. Property recorded at the Registry of Deeds for:

Worcester	
a. County	b. Certificate # (if registered land)
30935	342
c. Book	d. Page Number

B. Buffer Zone & Resource Area Impacts (temporary & permanent)

- 1. X Buffer Zone Only Check if the project is located only in the Buffer Zone of a Bordering Vegetated Wetland, Inland Bank, or Coastal Resource Area.
- 2. Inland Resource Areas (see 310 CMR 10.54-10.58; if not applicable, go to Section B.3, Coastal Resource Areas).

Check all that apply below. Attach narrative and any supporting documentation describing how the project will meet all performance standards for each of the resource areas altered, including standards requiring consideration of alternative project design or location.



Massachusetts Department of Environmental ProtectionProvideBureau of Resource Protection - WetlandsImage: Comparison of Comparison o

WPA Form 3 – Notice of Intent

Massachusetts Wetlands Protection Act M.G.L. c. 131, §40

Provided by MassDEP:

MassDEP File Number

Document Transaction Number Winchendon City/Town

B. Buffer Zone & Resource Area Impacts (temporary & permanent) (cont'd)

		Resourc	ce Area	Size of Proposed Alteration	Proposed Replacement (if any)
For all projects		a. 🗌	Bank	1. linear feet	2. linear feet
For all projects affecting other Resource Areas,		b. 🗌	Bordering Vegetated Wetland	1. square feet	2. square feet
please attach a narrative explaining how		c. 🗌	Land Under Waterbodies and	1. square feet	2. square feet
the resource area was delineated.			Waterways	3. cubic yards dredged	
	1	Resourc	e Area	Size of Proposed Alteration	Proposed Replacement (if any)
		d. 🗌	Bordering Land Subject to Flooding	1. square feet	2. square feet
		_		3. cubic feet of flood storage lost	4. cubic feet replaced
	(e. 🔄	Isolated Land Subject to Flooding	1. square feet	
				2. cubic feet of flood storage lost	3. cubic feet replaced
	1	f.	Riverfront Area	1. Name of Waterway (if available) - spec	ify coastal or inland
		2.	Width of Riverfront Area (c	check one):	
			25.ft Designated Day	nach Doveland Aroon anti-	
				nsely Developed Areas only	
			100 ft New agricultur	ral projects only	
			200 ft All other proje	cts	
		3. T	otal area of Riverfront Area	on the site of the proposed project	square feet
		4. P	roposed alteration of the Ri	iverfront Area:	
		a. to	tal square feet	b. square feet within 100 ft.	c. square feet between 100 ft. and 200 ft.
		5. H	as an alternatives analysis	been done and is it attached to this	NOI?
		6. N	las the lot where the activity	y is proposed created prior to Augu	st 1, 1996? 🗌 Yes 🗌 No
	3. [] Coas	stal Resource Areas: (See 3	310 CMR 10.25-10.35)	
	ſ	Note: fo	or coastal riverfront areas, p	please complete Section B.2.f. abo	ve.



Online Users:

Massachusetts Department of Environmental Protection Pr Bureau of Resource Protection - Wetlands

WPA Form 3 – Notice of Intent

Massachusetts Wetlands Protection Act M.G.L. c. 131, §40

Provic	led by MassDEP:
Ā	AssDEP File Number
<u>ר</u>	Document Transaction Number
V	Vinchendon
C	City/Town

B. Buffer Zone & Resource Area Impacts (temporary & permanent) (cont'd)

Check all that apply below. Attach narrative and supporting documentation describing how the project will meet all performance standards for each of the resource areas altered, including standards requiring consideration of alternative project design or location.

Include your document		<u>Resou</u>	<u>ce Area</u>	Size of Proposed Alteration	Proposed Replacement (if any)
transaction number		a. 🗌	Designated Port Areas	Indicate size under Land Unde	r the Ocean, below
(provided on your receipt page) with all		b. 🗌	Land Under the Ocean	1. square feet	
supplementary information you submit to the				2. cubic yards dredged	
Department.		с. 🗌	Barrier Beach	Indicate size under Coastal Bea	ches and/or Coastal Dunes below
		d. 🗌	Coastal Beaches	1. square feet	2. cubic yards beach nourishment
		e. 🗌	Coastal Dunes	1. square feet	2. cubic yards dune nourishment
				Size of Proposed Alteration	<u>Proposed Replacement (if anγ)</u>
		f.	Coastal Banks	1. linear feet	
		g. 🗌	Rocky Intertidal Shores	1. square feet	
		h. 🗌	Salt Marshes	1. square feet	2. sq ft restoration, rehab., creation
		i. 🗌	Land Under Salt Ponds	1. square feet	
				2. cubic yards dredged	
		j. 🗌	Land Containing Shellfish	1. square feet	
		k. 🗌	Fish Runs	Indicate size under Coastal Banl Ocean, and/or inland Land Unde above	
				1. cubic yards dredged	
		I. 🗌	Land Subject to		
	4.	□ Re	Coastal Storm Flowage storation/Enhancement	1. square feet	
		If the p	roject is for the purpose of footage that has been ent	f restoring or enhancing a wetland r tered in Section B.2.b or B.3.h abov	resource area in addition to the ve, please enter the additional
		a. square	e feet of BVW	b. square feet of S	Salt Marsh
:	5.	Pro	oject Involves Stream Cros	ssings	
		a. numbe	er of new stream crossings	b. number of repla	cement stream crossings



Massachusetts Department of Environmental Protection Provided by MassDEP: Bureau of Resource Protection - Wetlands

WPA Form 3 – Notice of Intent

Massachusetts Wetlands Protection Act M.G.L. c. 131, §40

MassDEP File Number
Document Transaction Number
Winchendon
City/Town

C. Other Applicable Standards and Requirements

This is a proposal for an Ecological Restoration Limited Project. Skip Section C and complete Appendix A: Ecological Restoration Limited Project Checklists – Required Actions (310 CMR 10.11).

Streamlined Massachusetts Endangered Species Act/Wetlands Protection Act Review

 Is any portion of the proposed project located in Estimated Habitat of Rare Wildlife as indicated on the most recent Estimated Habitat Map of State-Listed Rare Wetland Wildlife published by the Natural Heritage and Endangered Species Program (NHESP)? To view habitat maps, see the Massachusetts Natural Heritage Atlas or go to http://maps.massgis.state.ma.us/PRI_EST_HAB/viewer.htm.

a. 🗌 Yes	\boxtimes	No	If yes, include proof of mailing or hand delivery of NOI to:
			Natural Heritage and Endangered Species Program Division of Fisheries and Wildlife
			1 Rabbit Hill Road
MassGIS			Westborough, MA 01581
b. Date of map			พธรณบาบนฎก, พศ บาวบา

If yes, the project is also subject to Massachusetts Endangered Species Act (MESA) review (321 CMR 10.18). To qualify for a streamlined, 30-day, MESA/Wetlands Protection Act review, please complete Section C.1.c, and include requested materials with this Notice of Intent (NOI); *OR* complete Section C.2.f, if applicable. *If MESA supplemental information is not included with the NOI, by completing Section 1 of this form, the NHESP will require a separate MESA filing which may take up to 90 days to review (unless noted exceptions in Section 2 apply, see below).*

- c. Submit Supplemental Information for Endangered Species Review*
 - 1.
 Percentage/acreage of property to be altered:

(a) within wetland Resource Area

percentage/acreage

(b) outside Resource Area

percentage/acreage

- 2. 🗌 Assessor's Map or right-of-way plan of site
- 2. Project plans for entire project site, including wetland resource areas and areas outside of wetlands jurisdiction, showing existing and proposed conditions, existing and proposed tree/vegetation clearing line, and clearly demarcated limits of work **
 - (a) Project description (including description of impacts outside of wetland resource area & buffer zone)
 - (b) Photographs representative of the site

^{*} Some projects **not** in Estimated Habitat may be located in Priority Habitat, and require NHESP review (see http://www.mass.gov/eea/agencies/dfg/dfw/natural-heritage/regulatory-review/). Priority Habitat includes habitat for state-listed plants and strictly upland species not protected by the Wetlands Protection Act.

^{**} MESA projects may not be segmented (321 CMR 10.16). The applicant must disclose full development plans even if such plans are not required as part of the Notice of Intent process.

wpaform3.doc • rev. 2/8/2018



Massachusetts Department of Environmental Protection Provided by MassDEP:

Bureau of Resource Protection - Wetlands

WPA Form 3 – Notice of Intent

Massachusetts Wetlands Protection Act M.G.L. c. 131, §40

MassDEP File Number Document Transaction Number

Winchendon City/Town

C. Other Applicable Standards and Requirements (cont'd)

	(c) MESA filing fee (fee information available at http://www.mass.gov/dfwele/dfw/nhesp/regulatory_review/mesa/mesa_fee_schedule.htm). Make check payable to "Commonwealth of Massachusetts - NHESP" and <i>mail to NHESP</i> at above address			
	Project	s altering 10 or more acres of land, also sub	mit:	
	(d)	Vegetation cover type map of site		
(e) Project plans showing Priority & Estimated Habitat boundaries (f) OR Check One of the Following			ted Habitat boundaries	
1. Project is exempt from MESA review. Attach applicant letter indicating which MESA exemption applies. (See 321 CMR <u>http://www.mass.gov/dfwele/dfw/nhesp/regulatory_review/mesa/mesa_exemption</u> the NOI must still be sent to NHESP if the project is within estimated habitat pursu 310 CMR 10.37 and 10.59.)				
	2.	Separate MESA review ongoing.	a. NHESP Tracking # b. Date submitted to NHESP	
	3.	Separate MESA review completed. Include copy of NHESP "no Take" dete Permit with approved plan.	mination or valid Conservation & Management	
3. For coastal projects only, is any portion of the proposed project located below the mean high wate line or in a fish run?			sed project located below the mean high water	
	a. 🗌 Not applicable – project is in inland resource area only 🛛 b. 🗌 Yes 🔲 No			
	If yes, inclu	ide proof of mailing, hand delivery, or ele	ctronic delivery of NOI to either:	
	South Shore the Cape &	e - Cohasset to Rhode Island border, and Islands:	North Shore - Hull to New Hampshire border:	
	Southeast M Attn: Enviror 836 South R New Bedford	Marine Fisheries - Marine Fisheries Station Inmental Reviewer Rodney French Blvd. d, MA 02744 <u>F,EnvReview-South@state.ma.us</u>	Division of Marine Fisheries - North Shore Office Attn: Environmental Reviewer 30 Emerson Avenue Gloucester, MA 01930 Email: <u>DMF.EnvReview-North@state.ma.us</u>	

Also if yes, the project may require a Chapter 91 license. For coastal towns in the Northeast Region, please contact MassDEP's Boston Office. For coastal towns in the Southeast Region, please contact MassDEP's Southeast Regional Office.



Massachusetts Department of Environmental Protection Bureau of Resource Protection - Wetlands

WPA Form 3 – Notice of Intent

Massachusetts Wetlands Protection Act M.G.L. c. 131, §40

Provided by MassDEP	:
MassDEP File Nu	Imber

Document Transaction Number Winchendon City/Town

C. Other Applicable Standards and Requirements (cont'd)

4. Is any portion of the proposed project within an Area of Critical Environmental Concern (ACEC)?

Online Users: Include your document		a. Yes No If yes, provide name of ACEC (see instructions to WPA Form 3 or MassDEP Website for ACEC locations). Note: electronic filers click on Website.
transaction		b. ACEC
number (provided on your receipt page) with all	5.	Is any portion of the proposed project within an area designated as an Outstanding Resource Water (ORW) as designated in the Massachusetts Surface Water Quality Standards, 314 CMR 4.00?
supplementary information you		a. 🗌 Yes 🖾 No
submit to the Department.	6.	Is any portion of the site subject to a Wetlands Restriction Order under the Inland Wetlands Restriction Act (M.G.L. c. 131, § 40A) or the Coastal Wetlands Restriction Act (M.G.L. c. 130, § 105)?
		a. 🗌 Yes 🖾 No
	7.	Is this project subject to provisions of the MassDEP Stormwater Management Standards?
		 a. Yes. Attach a copy of the Stormwater Report as required by the Stormwater Management Standards per 310 CMR 10.05(6)(k)-(q) and check if: 1. Applying for Low Impact Development (LID) site design credits (as described in Stormwater Management Handbook Vol. 2, Chapter 3)
		2. A portion of the site constitutes redevelopment
		3. Proprietary BMPs are included in the Stormwater Management System.
		b. 🛛 No. Check why the project is exempt:
		1. 🖾 Single-family house
		2. Emergency road repair
		3. Small Residential Subdivision (less than or equal to 4 single-family houses or less than or equal to 4 units in multi-family housing project) with no discharge to Critical Areas.
	D.	Additional Information
		This is a proposal for an Ecological Restoration Limited Project. Skip Section D and complete

Appendix A: Ecological Restoration Notice of Intent – Minimum Required Documents (310 CMR 10.12).

Applicants must include the following with this Notice of Intent (NOI). See instructions for details.

Online Users: Attach the document transaction number (provided on your receipt page) for any of the following information you submit to the Department.

- 1. 🛛 USGS or other map of the area (along with a narrative description, if necessary) containing sufficient information for the Conservation Commission and the Department to locate the site. (Electronic filers may omit this item.)
- 2. 🛛 Plans identifying the location of proposed activities (including activities proposed to serve as a Bordering Vegetated Wetland [BVW] replication area or other mitigating measure) relative to the boundaries of each affected resource area



Massachusetts Department of Environmental Protection

Bureau of Resource Protection - Wetlands

ion Provided by MassDEP:

MassDEP File Number

Document Transaction Number Winchendon City/Town

WPA Form 3 – Notice of Intent

Massachusetts Wetlands Protection Act M.G.L. c. 131, §40

D. Additional Information (cont'd)

- 3. Identify the method for BVW and other resource area boundary delineations (MassDEP BVW Field Data Form(s), Determination of Applicability, Order of Resource Area Delineation, etc.), and attach documentation of the methodology.
- 4. X List the titles and dates for all plans and other materials submitted with this NOI.

a. Plan Title		
GRAZ Engineering, LLC	Paul F. Grasewicz	
b. Prepared By	c. Signed and Stamped by	
6/29/22	1"=20'	
d. Final Revision Date	e. Scale	

f. Additional Plan or Document Title

g. Date

- 5. If there is more than one property owner, please attach a list of these property owners not listed on this form.
- 6. Attach proof of mailing for Natural Heritage and Endangered Species Program, if needed.
- 7. 🗌 Attach proof of mailing for Massachusetts Division of Marine Fisheries, if needed.
- 8. 🛛 Attach NOI Wetland Fee Transmittal Form
- 9. Attach Stormwater Report, if needed.

E. Fees

1. Fee Exempt: No filing fee shall be assessed for projects of any city, town, county, or district of the Commonwealth, federally recognized Indian tribe housing authority, municipal housing authority, or the Massachusetts Bay Transportation Authority.

Applicants must submit the following information (in addition to pages 1 and 2 of the NOI Wetland Fee Transmittal Form) to confirm fee payment:

5085	6/28/22
2. Municipal Check Number	3. Check date
5086	6/28/22
4. State Check Number	5. Check date
Paul	Grasewicz
6. Payor name on check: First Name	7. Payor name on check: Last Name



Massachusetts Department of Environmental Protection Bureau of Resource Protection - Wetlands

WPA Form 3 – Notice of Intent

Massachusetts Wetlands Protection Act M.G.L. c. 131, §40

Provided by MassDEP:

MassDEP File Number

Document Transaction Number Winchendon City/Town

F. Signatures and Submittal Requirements

I hereby certify under the penalties of perjury that the foregoing Notice of Intent and accompanying plans, documents, and supporting data are true and complete to the best of my knowledge. I understand that the Conservation Commission will place notification of this Notice in a local newspaper at the expense of the applicant in accordance with the wetlands regulations, 310 CMR 10.05(5)(a).

I further certify under penalties of perjury that all abutters were notified of this application, pursuant to the requirements of M.G.L. c. 131, § 40. Notice must be made by Certificate of Mailing or in writing by hand delivery or certified mail (return receipt requested) to all abutters within 100 feet of the property line of the project location.

<u>Chris</u> Kuppindes <u>(1/29/27-</u> 1. Signature of Applicant <u>2. Date</u>

3. Signature of Property-Owner (if different) 5. Signature of Representative (if any)

4. Date <u>()</u>/29/22 6. Date

For Conservation Commission:

Two copies of the completed Notice of Intent (Form 3), including supporting plans and documents, two copies of the NOI Wetland Fee Transmittal Form, and the city/town fee payment, to the Conservation Commission by certified mail or hand delivery.

For MassDEP:

One copy of the completed Notice of Intent (Form 3), including supporting plans and documents, one copy of the NOI Wetland Fee Transmittal Form, and a copy of the state fee payment to the MassDEP Regional Office (see Instructions) by certified mail or hand delivery.

Other:

If the applicant has checked the "yes" box in any part of Section C, Item 3, above, refer to that section and the Instructions for additional submittal requirements.

The original and copies must be sent simultaneously. Failure by the applicant to send copies in a timely manner may result in dismissal of the Notice of Intent.



Massachusetts Department of Environmental Protection Bureau of Resource Protection - Wetlands **NOI Wetland Fee Transmittal Form** Massachusetts Wetlands Protection Act M.G.L. c. 131, §40

A. Applicant Information

Important: When filling out forms on the computer, use only the tab key to move your cursor - do not use the return key.

1.	Location of Project:		
	770 River Street	Winchendon	
	a. Street Address	b. City/Town	
	5086	\$42.50	
	c. Check number	d. Fee amount	
2.	Applicant Mailing Address:		
	Chris	Kapsimalis	
	a. First Name	b. Last Name	
	c. Organization		
	25 Pinewood Road		
	d. Mailing Address		
	Bolton	MA	01740
	e. City/Town	f. State	g. Zip Code
		chris.kapsimalis87@gmail.com	
	h. Phone Number i. Fax Number	j. Email Address	
3.	Property Owner (if different):		
	Julie	Horman (Deceased)	
	a. First Name	b. Last Name	
	c. Organization		
	770 River Street		
	d. Mailing Address		
	Winchendon	MA	01475
	e. City/Town	f. State	g. Zip Code

To calculate filing fees, refer to the category fee list and examples in the instructions for filling out WPA Form 3 (Notice of Intent). B. Fees

h. Phone Number

Fee should be calculated using the following process & worksheet. *Please see Instructions before filling out worksheet.*

j. Email Address

Step 1/Type of Activity: Describe each type of activity that will occur in wetland resource area and buffer zone.

Step 2/Number of Activities: Identify the number of each type of activity.

i. Fax Number

Step 3/Individual Activity Fee: Identify each activity fee from the six project categories listed in the instructions.

Step 4/Subtotal Activity Fee: Multiply the number of activities (identified in Step 2) times the fee per category (identified in Step 3) to reach a subtotal fee amount. Note: If any of these activities are in a Riverfront Area in addition to another Resource Area or the Buffer Zone, the fee per activity should be multiplied by 1.5 and then added to the subtotal amount.

Step 5/Total Project Fee: Determine the total project fee by adding the subtotal amounts from Step 4.

Step 6/Fee Payments: To calculate the state share of the fee, divide the total fee in half and subtract \$12.50. To calculate the city/town share of the fee, divide the total fee in half and add \$12.50.



Massachusetts Department of Environmental Protection Bureau of Resource Protection - Wetlands **NOI Wetland Fee Transmittal Form** Massachusetts Wetlands Protection Act M.G.L. c. 131, §40

B. Fees (continued)

Step 1/Type of Activity	Step 2/Number of Activities	Step 3/Individual Activity Fee	Step 4/Subtotal Activity Fee
Work on a septic system	1	\$110.00	\$110.00
Local Bylaw	1	\$75.00	
	Step 5/To	tal Project Fee:	\$185.00
	Step 6/F	ee Payments:	
	Total F	Project Fee:	\$185.00 a. Total Fee from Step 5
	State share	of filing Fee:	\$42.50 b. 1/2 Total Fee less \$ 12.50
	City/Town share	of filling Fee:	\$142.50 c. 1/2 Total Fee plus \$12.50

C. Submittal Requirements

a.) Complete pages 1 and 2 and send with a check or money order for the state share of the fee, payable to the Commonwealth of Massachusetts.

Department of Environmental Protection Box 4062 Boston, MA 02211

b.) To the Conservation Commission: Send the Notice of Intent or Abbreviated Notice of Intent; a copy of this form; and the city/town fee payment.

To MassDEP Regional Office (see Instructions): Send a copy of the Notice of Intent or Abbreviated Notice of Intent; a **copy** of this form; and a **copy** of the state fee payment. (E-filers of Notices of Intent may submit these electronically.)

Notification to Abutters Under the Massachusetts Wetlands Protection Act

In accordance with the second paragraph Massachusetts General Laws Chapter 131, Section 40, you are hereby notified of the following.


- A. The name of the applicant is Chris Kapsimalis.
- B. The applicant has filed a Notice of Intent with the Conservation Commission for the municipality of <u>Winchendon</u> seeking permission to remove, fill, dredge or alter an Area Subject to Protection under the Wetlands Protection Act (General Laws Chapter 131, Section 40). Specifically, the construction of a septic system partially within the 50' buffer of a wetland to serve an existing dwelling (770 River Street).
- C. The address of the lot where the activity is proposed is <u>770 River Street</u>; <u>Winchendon, MA (Map-4 Lot-136)</u>.
- D. Copies of the Notice of Intent may be examined at <u>GRAZ Engineering LLC</u>, <u>323 West Lake Road</u>, <u>Fitzwilliam</u>, <u>NH 03447</u> between the hours of 8am and 4 pm Monday through Friday by appointment only. For copies call 603-585-6959.
- E. Information regarding the date, time, and place of the public hearing may be obtained from the <u>Winchendon Conservation Commission</u> by checking the town website's meeting/agenda list or by calling <u>Matthew Marro</u> at 978-314-7858.
- F. Notice of public hearing, including date, time, and place, will be published in the newspaper at least 5 days in advance of the hearing.

Note: Notice of the public hearing, including its date, time, and location will be posted in the city or town hall not less than forty-eight hours in advance of hearing. At this time, the hearing is planned for July 14, 2022, at 6:00 P.M. Please verify if interested.

Note: You may also contact your local Conservation Commission or the nearest Department of Environmental Protection Regional Office for more information about this application or the Wetlands Protection Act. To contact DEP, call:

Central Region:508-792-7650
Southeast Region:508-946-2700

Northeast Region:617-654-6500 Western Region:413-784-1100





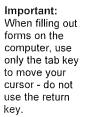
Massachusetts Department of Environmental Protection Bureau of Resource Protection - Wetlands MassDEP File Number

Provided by MassDEP:

WPA Form 3 – Notice of Intent

Massachusetts Wetlands Protection Act M.G.L. c. 131, §40

Document Transaction Number Winchendon City/Town





Note: Before completing this form consult your local Conservation Commission regarding any municipal bylaw or ordinance.

Project Location (Note: electronic filers will click on button to locate project site): 1.

	770 River Street	Winchendon	01475		
	a. Street Address	b. City/Town	c. Zip Code		
	Latitude and Longitude:	42.68438	-72.10366		
	Latitude and Longitude.	d. Latitude	e. Longitude		
	4	136			
	f. Assessors Map/Plat Number	g. Parcel /Lot Number			
2.	Applicant:				
	Chris	Kapsimalis			
	a. First Name	b. Last Name			
	c. Organization				
	25 Pinewood Road				
	d. Street Address				
	Bolton	MA	01740		
	e. City/Town	f. State	g. Zip Code		
		chris.kapsimalis87@gmai	l.com		
-	h. Phone Number i. Fax Number	j. Email Address			
	Property owner (required if different from applicant):				
	Property owner (required if different from appli	icant): 🛛 🗌 Check if more	e than one owner		
•	Property owner (required if different from appli Julie				
3.		icant): Check if more Horman (Deceased b. Last Name			
	Julie a. First Name	Horman (Deceased			
	Julie a. First Name c. Organization	Horman (Deceased			
	Julie a. First Name	Horman (Deceased			
	Julie a. First Name c. Organization 770 River Street d. Street Address	b. Last Name	3)		
	Julie a. First Name c. Organization 770 River Street	Horman (Deceased			
	Julie a. First Name c. Organization 770 River Street d. Street Address Winchendon e. City/Town	Horman (Deceased b. Last Name <u>MA</u> f. State	01475		
	Julie a. First Name c. Organization 770 River Street d. Street Address Winchendon	Horman (Deceased b. Last Name	01475		
	Julie a. First Name c. Organization 770 River Street d. Street Address Winchendon e. City/Town	Horman (Deceased b. Last Name <u>MA</u> f. State	01475		
	Julie a. First Name c. Organization 770 River Street d. Street Address Winchendon e. City/Town h. Phone Number i. Fax Number	Horman (Deceased b. Last Name <u>MA</u> f. State	01475		
	Julie a. First Name c. Organization 770 River Street d. Street Address Winchendon e. City/Town h. Phone Number i. Fax Number Representative (if any):	MA f. State j. Email address	01475		
	Julie a. First Name c. Organization 770 River Street d. Street Address Winchendon e. City/Town h. Phone Number i. Fax Number Representative (if any): Trevor	Horman (Deceased b. Last Name MA f. State j. Email address Fletcher	01475		
	Julie a. First Name c. Organization 770 River Street d. Street Address Winchendon e. City/Town h. Phone Number i. Fax Number Representative (if any): Trevor a. First Name	Horman (Deceased b. Last Name MA f. State j. Email address Fletcher	01475		
•	Julie a. First Name c. Organization 770 River Street d. Street Address Winchendon e. City/Town h. Phone Number i. Fax Number Representative (if any): Trevor a. First Name GRAZ Engineering, LLC	Horman (Deceased b. Last Name MA f. State j. Email address Fletcher	01475		
	Julie a. First Name c. Organization 770 River Street d. Street Address Winchendon e. City/Town h. Phone Number i. Fax Number Representative (if any): Trevor a. First Name GRAZ Engineering, LLC c. Company	Horman (Deceased b. Last Name MA f. State j. Email address Fletcher	01475		
	Julie a. First Name c. Organization 770 River Street d. Street Address Winchendon e. City/Town h. Phone Number i. Fax Number Representative (if any): Trevor a. First Name GRAZ Engineering, LLC c. Company 323 W Lake Road	Horman (Deceased b. Last Name MA f. State j. Email address Fletcher	01475		
•	Julie a. First Name c. Organization 770 River Street d. Street Address Winchendon e. City/Town h. Phone Number i. Fax Number Representative (if any): Trevor a. First Name GRAZ Engineering, LLC c. Company 323 W Lake Road d. Street Address	MA f. State j. Email address Fletcher b. Last Name	1) 01475 g. Zip Code		
- - -	Julie a. First Name c. Organization 770 River Street d. Street Address Winchendon e. City/Town h. Phone Number i. Fax Number Representative (if any): Trevor a. First Name GRAZ Engineering, LLC c. Company 323 W Lake Road d. Street Address Fitzwilliam	MA f. State j. Email address Fletcher b. Last Name	(1) 01475 g. Zip Code 03447 g. Zip Code		

\$110.00 \$42.50 \$142.50 (\$75 Local Bylaw) a. Total Fee Paid b. State Fee Paid c. City/Town Fee Paid



Massachusetts Department of Environmental Protection Provided by MassDEP: Bureau of Resource Protection - Wetlands

WPA Form 3 – Notice of Intent

Massachusetts Wetlands Protection Act M.G.L. c. 131, §40

MassDEP Fil	e Number
Document Tr	ansaction Number
Winchendo	on
Citv/Town	

A. General Information (continued)

6. General Project Description:

We are proposing the construction of a septic system partially within the 50' buffer zone of a wetland to service an existing house.

7a. Project Type Checklist: (Limited Project Types see Section A. 7b.)

	1. 🛛 Single Family Home	2. 🔲 Residential Subdivision
	3. Commercial/Industrial	4. Dock/Pier
	5. 🔲 Utilities	6. 🔲 Coastal engineering Structure
	7. Agriculture (e.g., cranberries, forestry)	8. Transportation
	9. 🗌 Other	
7b.		treated as a limited project (including Ecological .24 (coastal) or 310 CMR 10.53 (inland)? d project applies to this project. (See 310 CMR lete list and description of limited project types)
	2. Limited Project Type	

If the proposed activity is eligible to be treated as an Ecological Restoration Limited Project (310 CMR10.24(8), 310 CMR 10.53(4)), complete and attach Appendix A: Ecological Restoration Limited Project Checklist and Signed Certification.

8. Property recorded at the Registry of Deeds for:

b. Certificate # (if registered land)
342
d. Page Number

B. Buffer Zone & Resource Area Impacts (temporary & permanent)

- 1. X Buffer Zone Only Check if the project is located only in the Buffer Zone of a Bordering Vegetated Wetland, Inland Bank, or Coastal Resource Area.
- 2. Inland Resource Areas (see 310 CMR 10.54-10.58; if not applicable, go to Section B.3, Coastal Resource Areas).

Check all that apply below. Attach narrative and any supporting documentation describing how the project will meet all performance standards for each of the resource areas altered, including standards requiring consideration of alternative project design or location.



Massachusetts Department of Environmental Protection Bureau of Resource Protection - Wetlands

WPA Form 3 – Notice of Intent

Massachusetts Wetlands Protection Act M.G.L. c. 131, §40

Provided by MassDEP:

MassDEP File Number

Document Transaction Number Winchendon City/Town

B. Buffer Zone & Resource Area Impacts (temporary & permanent) (cont'd)

	Resou	<u>irce Area</u>	Size of Proposed Alteration	Proposed Replacement (if any)
For all projects	a. 🗌	Bank	1. linear feet	2. linear feet
affecting other Resource Areas, please attach a	b. 🗌	Bordering Vegetated Wetland	1. square feet	2. square feet
narrative explaining how	c. 🗌	Land Under Waterbodies and	1. square feet	2. square feet
the resource area was delineated.		Waterways	3. cubic yards dredged	
	Resou	<u>irce Area</u>	Size of Proposed Alteration	Proposed Replacement (if any)
	d. 🗌	Bordering Land Subject to Flooding	1. square feet	2. square feet
	e. 🗌	Isolated Land	3. cubic feet of flood storage lost	4. cubic feet replaced
	0.	Subject to Flooding	1. square feet	
			2. cubic feet of flood storage lost	3. cubic feet replaced
	f.	Riverfront Area	1. Name of Waterway (if available) - sr	pecify coastal or inland
	2.	Width of Riverfront Area	a (check one):	
		25 ft Designated	Densely Developed Areas only	
		🔲 100 ft New agricu	iltural projects only	
		200 ft All other pr	ojects	
	3.	Total area of Riverfront A	rea on the site of the proposed proj	ect: square feet
	4.	Proposed alteration of the	e Riverfront Area:	
	а.	total square feet	b. square feet within 100 ft.	c. square feet between 100 ft. and 200 ft.
	5.	Has an alternatives analy	sis been done and is it attached to t	his NOI?
	6.	Was the lot where the act	ivity is proposed created prior to Au	gust 1, 1996? 🗌 Yes 🗌 No
	3. 🗌 Co	astal Resource Areas: (Se	ee 310 CMR 10.25-10.35)	
	Note:	for coastal riverfront areas	s, please complete Section B.2.f . a	bove.



Massachusetts Department of Environmental Protection Provided by MassDEP: Bureau of Resource Protection - Wetlands

WPA Form 3 – Notice of Intent

MassDEP File Number

Document Transaction Number

Massachusetts W	/etlands	Protection	Act N	И.G.L.	c.	131,	§40
-----------------	----------	------------	-------	--------	----	------	-----

Winchendon City/Town

B. Buffer Zone & Resource Area Impacts (temporary & permanent) (cont'd)

Check all that apply below. Attach narrative and supporting documentation describing how the project will meet all performance standards for each of the resource areas altered, including standards requiring consideration of alternative project design or location.

Online Users: Include your document		Resou	irce Area	Size of Proposed Alteration	Proposed Replacement (if any)
transaction number		а. 🗌	Designated Port Areas	Indicate size under Land Und	er the Ocean, below
(provided on your receipt page) with all		b. 🗌	Land Under the Ocean	1. square feet	-
supplementary information you submit to the				2. cubic yards dredged	_
Department.		c.	Barrier Beach	Indicate size under Coastal Be	aches and/or Coastal Dunes below
		d. 🔲	Coastal Beaches	1. square feet	2. cubic yards beach nourishment
		e. 🗌	Coastal Dunes	1. square feet	2. cubic yards dune nourishment
				Size of Proposed Alteration	Proposed Replacement (if any)
		f.	Coastal Banks	1. linear feet	~
		g. 🗌	Rocky Intertidal Shores	1. square feet	-
		h. 🗌	Salt Marshes	1. square feet	2. sq ft restoration, rehab., creation
		i. 🗌	Land Under Salt Ponds	1. square feet	-
				2. cubic yards dredged	-
		j. 🗌	Land Containing Shellfish	1. square feet	-
		k. 🗌	Fish Runs		nks, inland Bank, Land Under the ler Waterbodies and Waterways,
				1. cubic yards dredged	-
		I. 🗌	Land Subject to Coastal Storm Flowage	1. square feet	-
	4.	If the p	estoration/Enhancement project is for the purpose of a footage that has been en	f restoring or enhancing a wetland tered in Section B.2.b or B.3.h abo	
		a. squar	e feet of BVW	b. square feet of	Salt Marsh
	5.	🗌 Pr	oject Involves Stream Cros	ssings	

a. number of new stream crossings



Massachusetts Department of Environmental Protection Provide Bureau of Resource Protection - Wetlands

WPA Form 3 – Notice of Intent

Massachusetts Wetlands Protection Act M.G.L. c. 131, §40

Ided by MassDE	-): -
MassDEP File N	umber
Document Trans	action Number
Winchendon	
City/Town	

C. Other Applicable Standards and Requirements

This is a proposal for an Ecological Restoration Limited Project. Skip Section C and complete Appendix A: Ecological Restoration Limited Project Checklists – Required Actions (310 CMR 10.11).

Streamlined Massachusetts Endangered Species Act/Wetlands Protection Act Review

 Is any portion of the proposed project located in Estimated Habitat of Rare Wildlife as indicated on the most recent Estimated Habitat Map of State-Listed Rare Wetland Wildlife published by the Natural Heritage and Endangered Species Program (NHESP)? To view habitat maps, see the Massachusetts Natural Heritage Atlas or go to http://maps.massgis.state.ma.us/PRI EST HAB/viewer.htm.

a. 🗌 Yes 🛛	\boxtimes	No	If yes, include proof of mailing or hand delivery of NOI to:
			Natural Heritage and Endangered Species Program
			Division of Fisheries and Wildlife
MassGIS			1 Rabbit Hill Road Westborough. MA 01581
b. Date of map			westborough, wa orbor

If yes, the project is also subject to Massachusetts Endangered Species Act (MESA) review (321 CMR 10.18). To qualify for a streamlined, 30-day, MESA/Wetlands Protection Act review, please complete Section C.1.c, and include requested materials with this Notice of Intent (NOI); OR complete Section C.2.f, if applicable. If MESA supplemental information is not included with the NOI, by completing Section 1 of this form, the NHESP will require a separate MESA filing which may take up to 90 days to review (unless noted exceptions in Section 2 apply, see below).

- c. Submit Supplemental Information for Endangered Species Review*
 - 1.
 Percentage/acreage of property to be altered:

(a) within wetland Resource Area

percentage/acreage

(b) outside Resource Area

percentage/acreage

- 2. Assessor's Map or right-of-way plan of site
- 2. Project plans for entire project site, including wetland resource areas and areas outside of wetlands jurisdiction, showing existing and proposed conditions, existing and proposed tree/vegetation clearing line, and clearly demarcated limits of work **
 - (a) Project description (including description of impacts outside of wetland resource area & buffer zone)
 - (b) Photographs representative of the site

^{*} Some projects **not** in Estimated Habitat may be located in Priority Habitat, and require NHESP review (see http://www.mass.gov/eea/agencies/dfg/dfw/natural-heritage/regulatory-review/). Priority Habitat includes habitat for state-listed plants and strictly upland species not protected by the Wetlands Protection Act.

^{**} MESA projects may not be segmented (321 CMR 10.16). The applicant must disclose full development plans even if such plans are not required as part of the Notice of Intent process.

wpaform3.doc • rev. 2/8/2018



Massachusetts Department of Environmental Protection

Bureau of Resource Protection - Wetlands

Provided by MassDEP:

MassDEP File Number

WPA Form 3 – Notice of Intent

Massachusetts Wetlands Protection Act M.G.L. c. 131, §40

Document Transaction Number Winchendon City/Town

C. Other Applicable Standards and Requirements (cont'd)

	(c) <u>http://w</u> Make c above a	MESA filing fee (fee information availab <u>ww.mass.gov/dfwele/dfw/nhesp/regulato</u> heck payable to "Commonwealth of Mas address	ory review/mesa/mesa fe	e_schedule.htm). a <i>mail to NHESP</i> at			
	Projects	altering 10 or more acres of land, also subr	nit:				
	(d) 🗌	Vegetation cover type map of site					
	(e) 🗌	Project plans showing Priority & Estimated Habitat boundaries					
	(f) OR	Check One of the Following					
	1. 🗌	Project is exempt from MESA review. Attach applicant letter indicating which M http://www.mass.gov/dfwele/dfw/nhesp/ the NOI must still be sent to NHESP if th 310 CMR 10.37 and 10.59.)	regulatory review/mesa/r	nesa exemptions.htm;			
	2. 🗌	Separate MESA review ongoing.	a. NHESP Tracking #	b. Date submitted to NHESP			
	3.	Separate MESA review completed. Include copy of NHESP "no Take" deter Permit with approved plan.	mination or valid Conserv	ration & Management			
		projects only, is any portion of the propo ish run?	sed project located below	the mean high water			
a. 🗌] Not a	oplicable – project is in inland resource a	irea only b. 🗌 Yes	🗌 No			
lf ye	s, incluc	e proof of mailing, hand delivery, or elec	ctronic delivery of NOI to	either:			
	h Shore Cape & Is	- Cohasset to Rhode Island border, and slands:	North Shore - Hull to New H	Hampshire border:			
Sout Attn: 836 New	heast Ma Environi South Ro Bedford	arine Fisheries - arine Fisheries Station mental Reviewer odney French Blvd. , MA 02744 .EnvReview-South@state.ma.us	Division of Marine Fisheries North Shore Office Attn: Environmental Review 30 Emerson Avenue Gloucester, MA 01930 Email: <u>DMF.EnvReview</u>	/er			

Also if yes, the project may require a Chapter 91 license. For coastal towns in the Northeast Region, please contact MassDEP's Boston Office. For coastal towns in the Southeast Region, please contact MassDEP's Southeast Regional Office.

З.



Massachusetts Department of Environmental Protection Provided by MassDEP: Bureau of Resource Protection - Wetlands

WPA Form 3 – Notice of Intent

Massachusetts Wetlands Protection Act M.G.L. c. 131, §40

66	18									
M	as	ssE)EF	P Fi	le	Nu	ml	bei	.	

Document Transaction Number Winchendon City/Town

C. Other Applicable Standards and Requirements (cont'd)

4. Is any portion of the proposed project within an Area of Critical Environmental Concern (ACEC)?

Online Users: Include your document		a. Yes X No If yes, provide name of ACEC (see instructions to WPA Form 3 or MassDEP Website for ACEC locations). Note: electronic filers click on Website.
transaction		b. ACEC
number (provided on your receipt page) with all	5.	Is any portion of the proposed project within an area designated as an Outstanding Resource Water (ORW) as designated in the Massachusetts Surface Water Quality Standards, 314 CMR 4.00?
supplementary information you		a. 🗌 Yes 🖾 No
submit to the Department.	6.	Is any portion of the site subject to a Wetlands Restriction Order under the Inland Wetlands Restriction Act (M.G.L. c. 131, § 40A) or the Coastal Wetlands Restriction Act (M.G.L. c. 130, § 105)?
		a. 🗌 Yes 🖾 No
	7.	Is this project subject to provisions of the MassDEP Stormwater Management Standards?
		 a. Yes. Attach a copy of the Stormwater Report as required by the Stormwater Management Standards per 310 CMR 10.05(6)(k)-(q) and check if: 1. Applying for Low Impact Development (LID) site design credits (as described in Stormwater Management Handbook Vol. 2, Chapter 3)
		2. A portion of the site constitutes redevelopment
		3. Proprietary BMPs are included in the Stormwater Management System.
		b. No. Check why the project is exempt:
		1. Single-family house
		2. Emergency road repair
		3. Small Residential Subdivision (less than or equal to 4 single-family houses or less than or equal to 4 units in multi-family housing project) with no discharge to Critical Areas.
	D.	Additional Information
		This is a proposal for an Ecological Restoration Limited Project. Skip Section D and complete Appendix A: Ecological Restoration Notice of Intent – Minimum Required Documents (310 CMR 10.12).
		Applicants must include the following with this Notice of Intent (NOI). See instructions for details.

Online Users: Attach the document transaction number (provided on your receipt page) for any of the following information you submit to the Department.

- 1. USGS or other map of the area (along with a narrative description, if necessary) containing sufficient information for the Conservation Commission and the Department to locate the site. (Electronic filers may omit this item.)
- 2. Plans identifying the location of proposed activities (including activities proposed to serve as a Bordering Vegetated Wetland [BVW] replication area or other mitigating measure) relative to the boundaries of each affected resource area.



Massachusetts Department of Environmental Protection

Bureau of Resource Protection - Wetlands

Provided by MassDEP:

MassDEP File Number

Document Transaction Number Winchendon City/Town

		v	NACICE	\mathbf{O}	IIICIII	5	
Massachusetts	Wet	lands	Protection	Ac	t M.G.L.	c. 131,	§40

WPA Form 3 - Notico of Intent

D. Additional Information (cont'd)

- 3. Identify the method for BVW and other resource area boundary delineations (MassDEP BVW Field Data Form(s), Determination of Applicability, Order of Resource Area Delineation, etc.), and attach documentation of the methodology.
- 4. A List the titles and dates for all plans and other materials submitted with this NOI.

a. Plan Title	
GRAZ Engineering, LLC	Paul F. Grasewicz
b. Prepared By	c. Signed and Stamped by
6/29/22	1"=20'
d. Final Revision Date	e. Scale

f. Additional Plan or Document Title

g. Date

- 5. If there is more than one property owner, please attach a list of these property owners not listed on this form.
- 6. Attach proof of mailing for Natural Heritage and Endangered Species Program, if needed.
- 7. Attach proof of mailing for Massachusetts Division of Marine Fisheries, if needed.
- 8. Attach NOI Wetland Fee Transmittal Form
- 9. Attach Stormwater Report, if needed.

E. Fees

1. Fee Exempt: No filing fee shall be assessed for projects of any city, town, county, or district of the Commonwealth, federally recognized Indian tribe housing authority, municipal housing authority, or the Massachusetts Bay Transportation Authority.

Applicants must submit the following information (in addition to pages 1 and 2 of the NOI Wetland Fee Transmittal Form) to confirm fee payment:

5085	6/28/22
2. Municipal Check Number	3. Check date
5086	6/28/22
4. State Check Number	5. Check date
Paul	Grasewicz
6. Payor name on check: First Name	7. Payor name on check: Last Name



Massachusetts Department of Environmental Protection Bureau of Resource Protection - Wetlands

Provided by MassDEP:

MassDEP File Number

WPA Form 3 – Notice of Intent

Massachusetts Wetlands Protection Act M.G.L. c. 131, §40

Document Transaction Number Winchendon City/Town

F. Signatures and Submittal Requirements

I hereby certify under the penalties of perjury that the foregoing Notice of Intent and accompanying plans, documents, and supporting data are true and complete to the best of my knowledge. I understand that the Conservation Commission will place notification of this Notice in a local newspaper at the expense of the applicant in accordance with the wetlands regulations, 310 CMR 10.05(5)(a).

I further certify under penalties of perjury that all abutters were notified of this application, pursuant to the requirements of M.G.L. c. 131, § 40. Notice must be made by Certificate of Mailing or in writing by hand delivery or certified mail (return receipt requested) to all abutters within 100 feet of the property line of the project location.

Chris Kupponulis ______<u>()/29/27</u> 2. Date

3. Signature of Property-Owner (if different) 5. Signature of Representative (if any)

For Conservation Commission:

Two copies of the completed Notice of Intent (Form 3), including supporting plans and documents, two copies of the NOI Wetland Fee Transmittal Form, and the city/town fee payment, to the Conservation Commission by certified mail or hand delivery.

For MassDEP:

One copy of the completed Notice of Intent (Form 3), including supporting plans and documents, one copy of the NOI Wetland Fee Transmittal Form, and a copy of the state fee payment to the MassDEP Regional Office (see Instructions) by certified mail or hand delivery.

Other:

If the applicant has checked the "yes" box in any part of Section C, Item 3, above, refer to that section and the Instructions for additional submittal requirements.

The original and copies must be sent simultaneously. Failure by the applicant to send copies in a timely manner may result in dismissal of the Notice of Intent.



Massachusetts Department of Environmental Protection Bureau of Resource Protection - Wetlands **NOI Wetland Fee Transmittal Form** Massachusetts Wetlands Protection Act M.G.L. c. 131, §40

A. Applicant Information

Important: When filling out forms on the computer, use only the tab key to move your cursor - do not use the return key.

1. Location of Pr	oject:			
770 River Stre	et	Winchendon		
a. Street Address		b. City/Town		
5086		\$42.50		
c. Check number		d. Fee amount		
2. Applicant Mai	ing Address:			
Chris		Kapsimalis		
a. First Name		b. Last Name		
c. Organization				
25 Pinewood	Road			
d. Mailing Addres	S			
Bolton		MA	01740	
e. City/Town		f. State	g. Zip Code	
		chris.kapsimalis87@gmail.com		
h. Phone Number	i. Fax Number	j. Email Address		
3. Property Own	er (if different):			
Julie		Horman (Deceased)		
a. First Name		b. Last Name		
c. Organization		· · · · · · · · · · · · · · · · · · ·		
770 River Stre	et			
d. Mailing Addres	S			
Winchendon		MA	01475	
e. City/Town		f. State	g. Zip Code	
h. Phone Number	i. Fax Number	j. Email Address		

To calculate filing fees, refer to the category fee list and examples in the instructions for filling out WPA Form 3 (Notice of Intent).

B. Fees

Fee should be calculated using the following process & worksheet. *Please see Instructions before filling out worksheet.*

Step 1/Type of Activity: Describe each type of activity that will occur in wetland resource area and buffer zone.

Step 2/Number of Activities: Identify the number of each type of activity.

Step 3/Individual Activity Fee: Identify each activity fee from the six project categories listed in the instructions.

Step 4/Subtotal Activity Fee: Multiply the number of activities (identified in Step 2) times the fee per category (identified in Step 3) to reach a subtotal fee amount. Note: If any of these activities are in a Riverfront Area in addition to another Resource Area or the Buffer Zone, the fee per activity should be multiplied by 1.5 and then added to the subtotal amount.

Step 5/Total Project Fee: Determine the total project fee by adding the subtotal amounts from Step 4.

Step 6/Fee Payments: To calculate the state share of the fee, divide the total fee in half and subtract \$12.50. To calculate the city/town share of the fee, divide the total fee in half and add \$12.50.



Massachusetts Department of Environmental Protection Bureau of Resource Protection - Wetlands **NOI Wetland Fee Transmittal Form** Massachusetts Wetlands Protection Act M.G.L. c. 131, §40

B. Fees (continued)

Step 1/Type of Activity	Step 2/Number of Activities	Step 3/Individual Activity Fee	Step 4/Subtotal Activity Fee
Work on a septic system	1	\$110.00	\$110.00
Local Bylaw	1	\$75.00	
	AND AN A 1977 1 11		
	<u></u>		
	·····		
	Step 5/To	tal Project Fee:	\$185.00
	Step 6/F		
	Total Project Fee:		\$185.00 a. Total Fee from Step 5
	State share	State share of filing Fee:	
	City/Town share of filling Fee:		\$142.50 c. 1/2 Total Fee plus \$12.50

C. Submittal Requirements

a.) Complete pages 1 and 2 and send with a check or money order for the state share of the fee, payable to the Commonwealth of Massachusetts.

Department of Environmental Protection Box 4062 Boston, MA 02211

b.) To the Conservation Commission: Send the Notice of Intent or Abbreviated Notice of Intent; a copy of this form; and the city/town fee payment.

To MassDEP Regional Office (see Instructions): Send a copy of the Notice of Intent or Abbreviated Notice of Intent; a **copy** of this form; and a **copy** of the state fee payment. (E-filers of Notices of Intent may submit these electronically.)

AFFIDAVIT OF SERVICE

Under the Massachusetts Wetlands Protection Act

(to be submitted to the Massachusetts Department of Environmental Protection and the Conservation Commission when filing a Notice of Intent)

I, Paul F. Grasewicz, hereby certify under the pains and penalties of perjury that on June 30, 2022 I gave notification to abutters in compliance with the second paragraph of Massachusetts General Laws Chapter 131, Section 40, and the DEP Guide to Abutter Notification dated April 8, 1994, in connection with the following matter:

A Notice of Intent filed under the Massachusetts Wetlands Protection Act by Asher Construction, LLC with the Winchendon Conservation Commission on June 30, 2022 for property located at 770 River Street (Map-4 Lot-136) Winchendon, MA. The form of the notification, and a list of the abutters to whom it was given are attached to this Affidavit of Service.

Van Bing

Name

<u>June 30, 2022</u> Date



Subject Property:


Parcel Number:	4-0-136	Mailing Address:	HORMAN JULIE A HORMAN S DEAN
CAMA Number:	4-0-136		38 OLD MARLBORO RD
Property Address:	770 RIVER ST		MAYNARD, MA 01754
Abutters:		n san da se an	
Parcel Number:	4-0-135	Mailing Address:	LEBLANC, ROGER O.
CAMA Number:	4-0-135		760 RIVER STREET
Property Address:	760 RIVER ST		WINCHENDON, MA 01475
Parcel Number:	4-0-137	Mailing Address:	LAMPI, DAVID W. LOZEAU, SHANNON A.
CAMA Number:	4-0-137		780 RIVER STREET
Property Address:	780 RIVER ST		WINCHENDON, MA 01475
Parcel Number:	4-0-169	Mailing Address:	MCNEIL, SEAN P.
CAMA Number:	4-0-169		761 RIVER STREET
Property Address:	761 RIVER ST		WINCHENDON, MA 01475
Parcel Number: CAMA Number: Property Address:	4-0-172 4-0-172 751 RIVER ST	Mailing Address:	GIOVANNUCCI MICHAEL HASLAM- GIOVANNUCCI CHRISTINE 751 RIVER ST WINCHENDON, MA 01475
Parcel Number: CAMA Number: Property Address:	4-0-4 4-0-4 RIVER ST	Mailing Address:	COMMONWEALTH OF MASSACHUSETTS DEPARTMENT OF FISH AND GAME 251 CAUSEWAY ST SUITE 400 BOSTON, MA 02114
Parcel Number: CAMA Number: Property Address:	4-0-79 4-0-79 RIVER ST	Mailing Address:	



www.cai-tech.com

6/29/2022

Data shown on this report is provided for planning and informational purposes only. The municipality and CAI Technologies are not responsible for any use for other purposes or misuse or misrepresentation of this report.



Notification to Abutters Under the Massachusetts Wetlands Protection Act

In accordance with the second paragraph Massachusetts General Laws Chapter 131, Section 40, you are hereby notified of the following.

- A. The name of the applicant is Chris Kapsimalis.
- B. The applicant has filed a Notice of Intent with the Conservation Commission for the municipality of <u>Winchendon</u> seeking permission to remove, fill, dredge or alter an Area Subject to Protection under the Wetlands Protection Act (General Laws Chapter 131, Section 40). Specifically, the construction of a septic system partially within the 50' buffer of a wetland to serve an existing dwelling (770 River Street).
- C. The address of the lot where the activity is proposed is <u>770 River Street</u>; <u>Winchendon, MA (Map-4 Lot-136)</u>.
- D. Copies of the Notice of Intent may be examined at <u>GRAZ Engineering LLC</u>, <u>323 West Lake Road</u>, Fitzwilliam, NH 03447 between the hours of 8am and 4 pm Monday through Friday by appointment only. For copies call 603-585-6959.
- E. Information regarding the date, time, and place of the public hearing may be obtained from the <u>Winchendon Conservation Commission</u> by checking the town website's meeting/agenda list or by calling <u>Matthew Marro</u> at 978-314-7858.
- F. Notice of public hearing, including date, time, and place, will be published in the newspaper at least 5 days in advance of the hearing.

Note: Notice of the public hearing, including its date, time, and location will be posted in the city or town hall not less than forty-eight hours in advance of hearing. At this time, the hearing is planned for July 14, 2022, at 6:00 P.M. Please verify if interested.

Note: You may also contact your local Conservation Commission or the nearest Department of Environmental Protection Regional Office for more information about this application or the Wetlands Protection Act. To contact DEP, call:

Central Region:508-792-7650	Northeast Region:617-654-6500
Southeast Region:508-946-2700	Western Region:413-784-1100



Subject Property:

Property Address: 770

Parcel Number:

CAMA Number:

4-0-136	Mailing Address:	HORMAN JULIE A HORMAN S DEAN
4-0-136		38 OLD MARLBORO RD
770 RIVER ST		MAYNARD, MA 01754

Abutters:

Parcel Number:	4-0-135	Mailing Address:	LEBLANC, ROGER O.
CAMA Number:	4-0-135		760 RIVER STREET
Property Address:	760 RIVER ST		WINCHENDON, MA 01475
Parcel Number:	4-0-137	Mailing Address:	LAMPI, DAVID W. LOZEAU, SHANNON A.
CAMA Number:	4-0-137		780 RIVER STREET
Property Address:	780 RIVER ST		WINCHENDON, MA 01475
Parcel Number:	4-0-169	Mailing Address:	MCNEIL, SEAN P.
CAMA Number:	4-0-169		761 RIVER STREET
Property Address:	761 RIVER ST		WINCHENDON, MA 01475
Parcel Number: CAMA Number: Property Address:	4-0-172 4-0-172 751 RIVER ST	Mailing Address:	GIOVANNUCCI MICHAEL HASLAM- GIOVANNUCCI CHRISTINE 751 RIVER ST WINCHENDON, MA 01475
Parcel Number: CAMA Number: Property Address:	4-0-4 4-0-4 RIVER ST	Mailing Address:	COMMONWEALTH OF MASSACHUSETTS DEPARTMENT OF FISH AND GAME 251 CAUSEWAY ST SUITE 400 BOSTON, MA 02114
Parcel Number: CAMA Number: Property Address:	4-0-79 4-0-79 RIVER ST	Mailing Address:	LEBLANC, ROGER O. LEBLANC, JOYCE M. 760 RIVER STREET WINCHENDON, MA 01475



www.cai-tech.com

Data shown on this report is provided for planning and informational purposes only. The municipality and CAI Technologies are not responsible for any use for other purposes or misuse or misrepresentation of this report.

AFFIDAVIT OF SERVICE

Under the Massachusetts Wetlands Protection Act

(to be submitted to the Massachusetts Department of Environmental Protection and the Conservation Commission when filing a Notice of Intent)

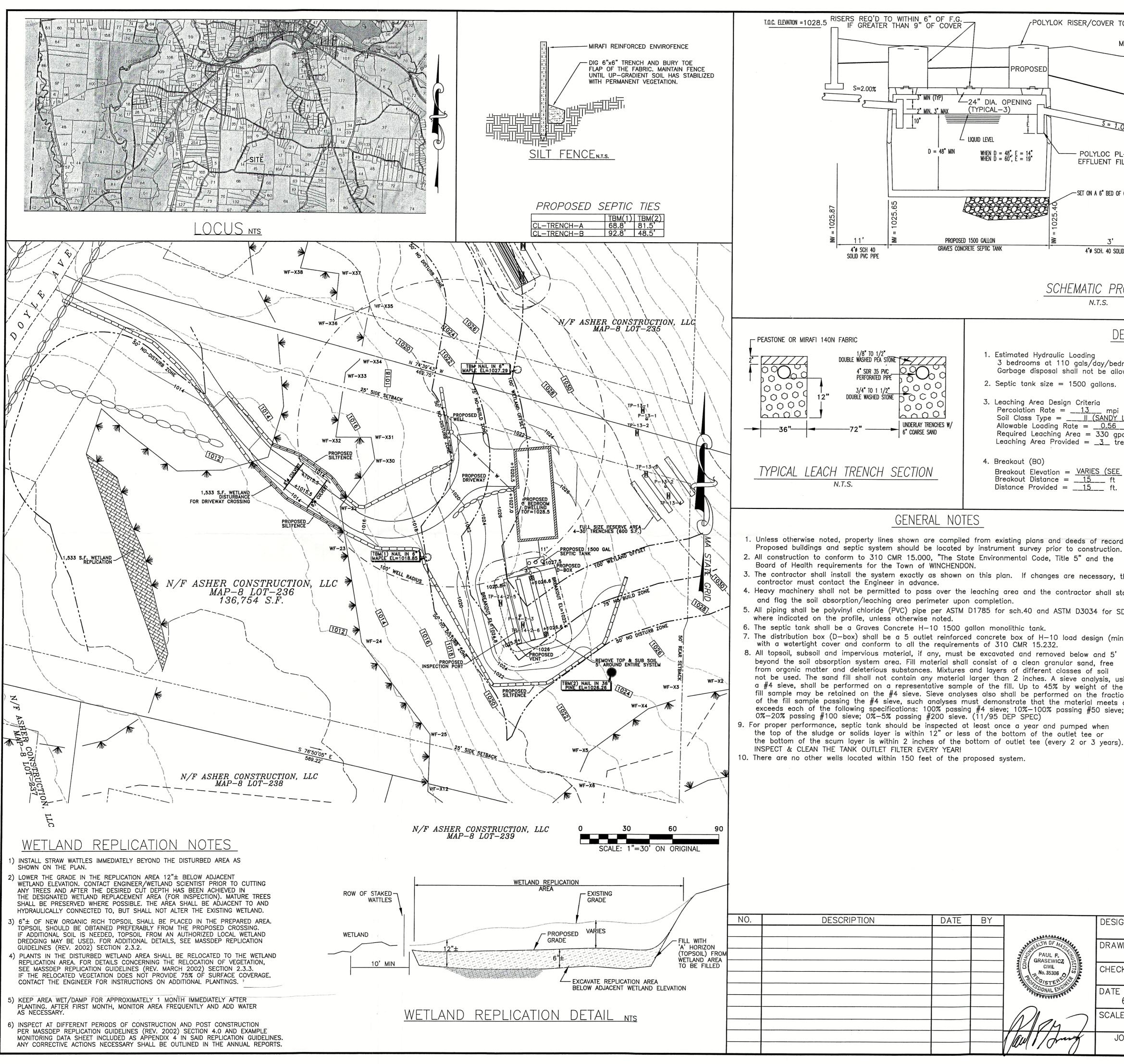
I, Paul F. Grasewicz, hereby certify under the pains and penalties of perjury that on June 30, 2022 I gave notification to abutters in compliance with the second paragraph of Massachusetts General Laws Chapter 131, Section 40, and the DEP Guide to Abutter Notification dated April 8, 1994, in connection with the following matter:

A Notice of Intent filed under the Massachusetts Wetlands Protection Act by Asher Construction, LLC with the Winchendon Conservation Commission on June 30, 2022 for property located at 770 River Street (Map-4 Lot-136) Winchendon, MA. The form of the notification, and a list of the abutters to whom it was given are attached to this Affidavit of Service.

Jan Bing

Name

<u>June 30, 2022</u> Date



TO FINISH GRADE	OMPONENTS SHALL BE INSPECTION PORT R		VENT STACK
MARKED WITH METAI		H 40 PVC WRAPPED	
	PURPOSES. BOTTOM OF STONE SCREW CAP AT FINI	TO FINISHED GRADE.	
	9" MAX (RISER REQ'D IF >9" DEEP)	INISH GRADE SLOPE => 2%	3'MIN
	36" MAX		OIL (LOAM) & SEEDED
.00%	4" TEE WHEN S > 8%		
PL-122		<u>\$=.005</u>	
TILTER			RAISED END HEADER
IF CRUSHED STONE			000 000 1TRENCH ELEV = TABLE
=1005 37			
LID PVC PIPE	E H−10 LOADING E E DISTRIBUTION BOX 4"ø SCH. 40	4"ø SCH. 40	
	SOLID PVC PIPE	PERFORATED PVC PIPE	GW ELEV= TABLE
ROFILE	TRENCH # PIPE INV *A* PIPE IN 1 1025.1 102	W "B" TRENCH ELEV BREAKOUT EX. GND. EL 4.9 1023.9 1025.6 1022.9	GND. H20 EL.
	2 1024.7 102 3 1024.3 102	4.51023.51025.21022.54.11023.11024.81022.1	1019.5 1019.1
ESIGN CRITER	210		
LOIN ONTLY			
droom = 330 gpd owed with this syst	em.		
			SEND Xisting contour
			ROPOSED CONTOUR
<u>LOAM)</u> gpd/sf pd /0.56gpd	/sf = <u>590</u> sf (Title V)	and a second	EEP HOLE TEST PIT ERCOLATION TEST
renches X <u>40</u> ft	trench length X 5 sf/lf = $_600$ sf		ROPOSED SPOT ELEVATION
E_TABLE)	15' TOP PEASTONE = B.O		
	OR BARRIER OR		
4	DEEP HOLE & PERC	TEST DATA tests	
n. PERFC	RMED BY: TREVOR FLETCHER, S.E.	DEEP HOLE # <u>TP-13-</u> 3 DE	0"
the	JIM ABARE & STEVE CALICHMAN SSED BY: <u>B.O.H. WINCHENDON</u>	- 10YR 3/2 A	10YR 3/2 A 12"
stake	MARCH 7, 2022	- 7.5YR 4/4 B	7.5YR 4/4 B
SDR35	HOLE $\# IP = 13 = 1$ DEEP HOLE $\# IP = 13 = 2$	LOAMY SAND 5Y 5/6 C1	LOAMY SAND 5Y 5/6 C1
in.)	OYR 3/2 A 10YR 3/2 A FSL 10" FSL 9"	5Y //2	FINE SAND 26"
LOAM	YR 4/4 B 7.5YR 4/4 B IY SAND 18" LOAMY SAND 13	79"	C2
Ising	5Y 5/6 C1 5Y 5/6 C1	ESWT= <u>42</u> STANDING WATER <u>=</u> –	ESWT= <u>42</u> STANDING WATER <u>=</u>
	IE SAND 26" FINE SAND 24 5Y 7/2 C2 5Y 7/2 C2 C2	" GRD EL <u>1031.3</u> ESHWT \checkmark EL <u>1027.8</u> WATER EL <u>N/A</u>	GRD EL <u>1032.1</u> ESHWT <u>▼</u> EL <u>1028.6</u> WATER EL <u>N/A</u>
e; ESWT=			
	NG WATER STANDING WATER GRD EL 1033.7 GRD EL 1032.0	DATE: JUNE 13 DEEP HOLE # TP-14-2-5 DE	
ESHW	T $\underline{\nabla}$ EL <u>1030.4</u> ESHWT $\underline{\nabla}$ EL <u>1028.6</u> ATER EL <u>N/A</u> WATER EL <u>N/A</u>	FSL 0" 10YR 3/3 A	FSL 0" 10YR 3/2 A
*TESTIN	G ON LOT INITIALLY CONDUCTED AS 'LOT-13'	FSL 9" 7.5YR 4/3 B	FSL 8"
		LOAMY SAND 15" 10YR 4/6	LOAMY SAND 16"
		LOAMY SAND 65"	FINE SAND 37"
PERC TEST NU PERC-13		10YR 6/2 C2	5Y 7/2 C2
PERC-13 PERC-14-	-2 40" 12 MPI		ESWT= <u>36"</u> SEEPS @ 54"
		GRD EL <u>1021.7</u> ESHWT <u></u> EL <u>1018.7</u>	GRD EL <u>1022.4</u> ESHWT <u>▼</u> EL <u>1019.4</u>
		WATER EL N/A	WATER EL N/A
GNED BY	PROPOSED SINGLE FAMILY RES	SIDENCE SEDTIC DESI	GN & NOI DIAN
TWF WN BY	MAP-	-8 LOT-236	GIN & INUL PLAN
TWF DOYLE AVE; WINCHENDON, MA			
PFG	ASHER CO	NSTRUCTION, LLC	
6/27/22		ASHUA ROAD N, NH 03458	
E 1"=30'	GRAZ Enginee	ering, LLC	
OB NUMBER 21183			SHEET 1 OF 1
	323 WEST LAKE RD.; FITZWILLIAM, NH 03	J++/; (OUJ) J83-6959	